

2nd ClimWine Symposium I XIVth International Terroir Congress

FIRST STEP IN THE PREPARATION OF A SOIL MAP OF THE PROTECTED DESIGNATION OF ORIGIN VALDEPEÑAS (CENTRAL SPAIN).

Bravo, S.^{1*}; Garcia-Navarro, F.J.¹; Amorós, J.A.¹; Perez-De-Los-Reyes, C.¹; Garcia-Pradas, J.¹; Jimenez-Ballesta, R.²

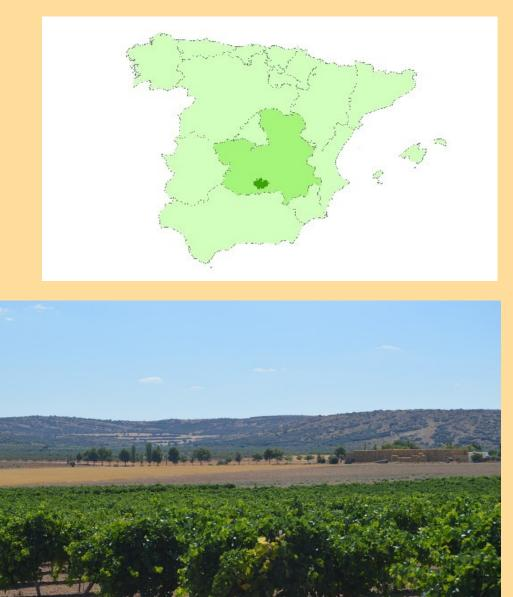
¹ University of Castilla-La Mancha. H.T.S. Agricultural Engineer of Ciudad Real. Ronda de Calatrava, 7, 13071 Ciudad Real.

Spain.

² University Autónoma of Madrid. Department of Geology and Geochemistry. Faculty of Science. 28049 Madrid * Corresponding author: sandra.bravo@uclm.es

ABSTRACT





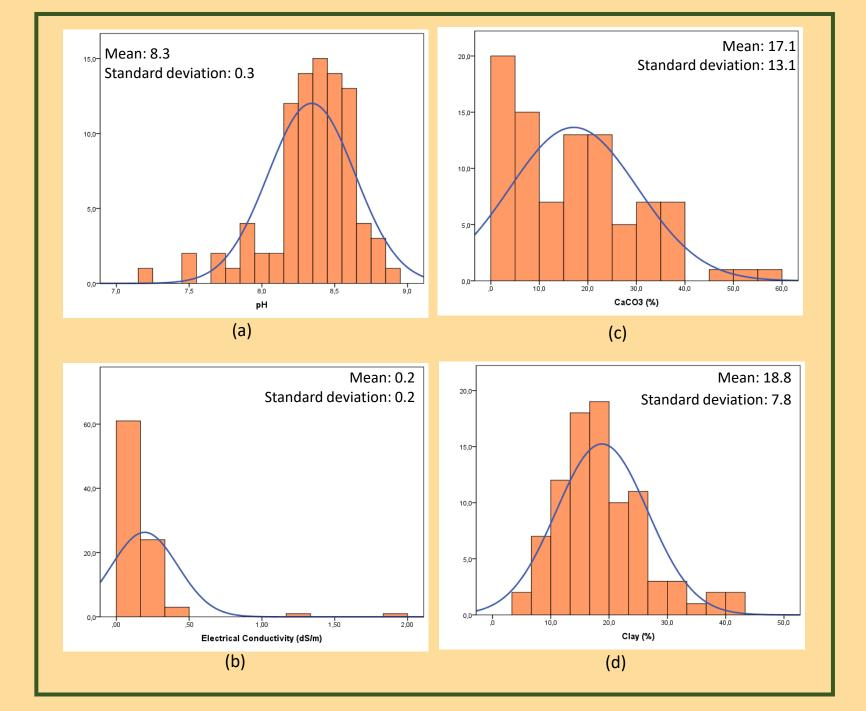
The Protected Designation of Origin (P.D.O.) Valdepeñas is located in the south of the province of Ciudad rcli Real (Central Spain) with 22,000 ha of vineyard (Fig. 1). The characterization of group the soils of the P.D.O. Valdepeñas the profiles studied according to their physico-chemical characteristics and the 3 concentration of the most relevant geochemical elements are reported in this work. This information constitute a first step in the elaboration of a viticulture soil map.

MATERIAL AND METHODS



Fig 1. Located of P.D.O Valdepeñas (Ciudad Real, Spain)

In this study, 90 vineyard soils profile were analysed through the territory of the P.D.O. All profiles were sampled and described according to FAO and classified according to Soil Taxonomy and FAO. The samples were dried and sieved previously to the determination of physico-chemical parameters, following standards protocols. The contents of major and trace elements were analysed by X-Ray fluorescence. Statistical study was made using SPSS program and trend maps were made using Arc-GIS program (both programs licenced by University of Castilla-La Mancha.



RESULTS

In the histograms (Fig. 2) it can be observed that the soils of the P.D.O. Valdepeñas are: alkaline (average pH = 8.3), not saline (mean electrical conductivity 0.2 dS/m), with a high percentage in CaCO₃ (mean 17.1%) and texture slightly clayed (average clay = 18.8%). Figure 3 shows the spatial distribution of two of the most important characteristic physical-chemical properties of the studied area: pH and CaCO₃ content.

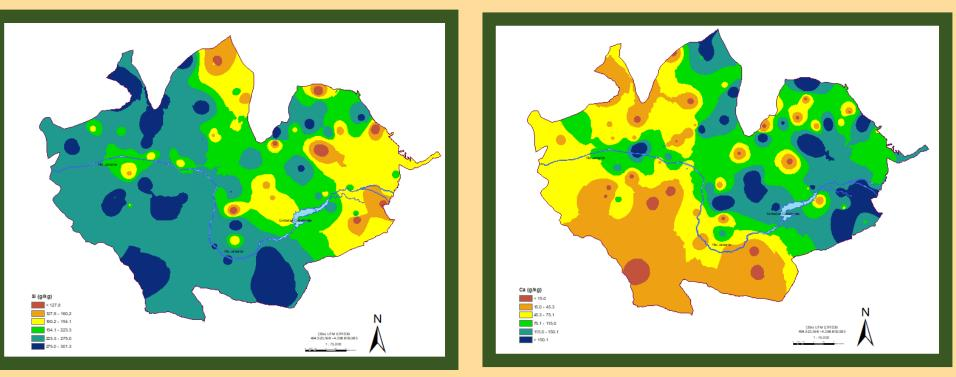
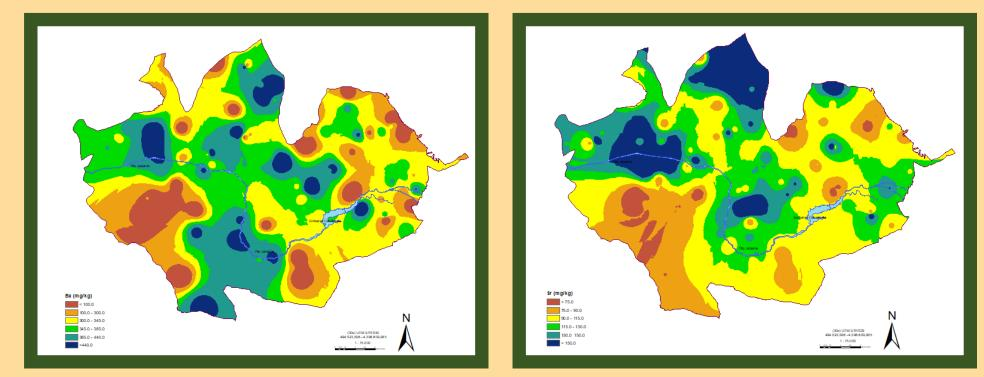


Fig 4. Maps of spatial distribution of Si (left) and Ca (right) in the P.D.O Valdepeñas



July

ω

 \bigcirc

Fig 2. Histograms of the principal characteristic physico-chemical of soils: pH (a); electrical conductivity (b); CaCO3 (c) and clay (d).

Fig 5. Maps of spatial distribution of Ba (left) and Sr (right) in the P.D.O Valdepeñas

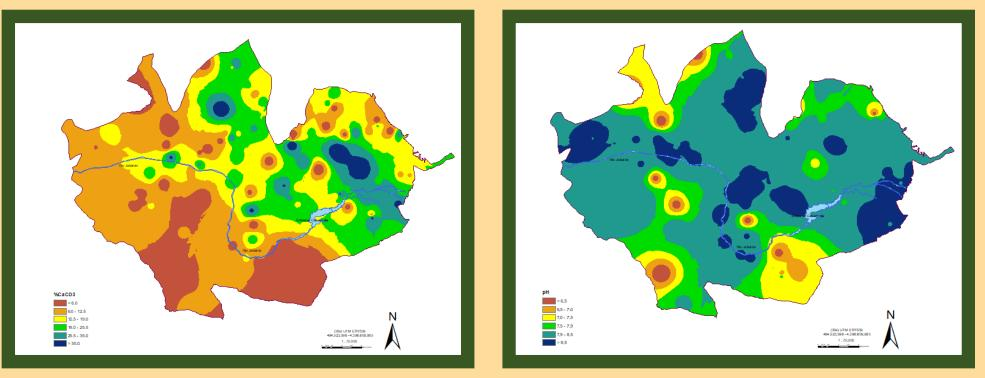
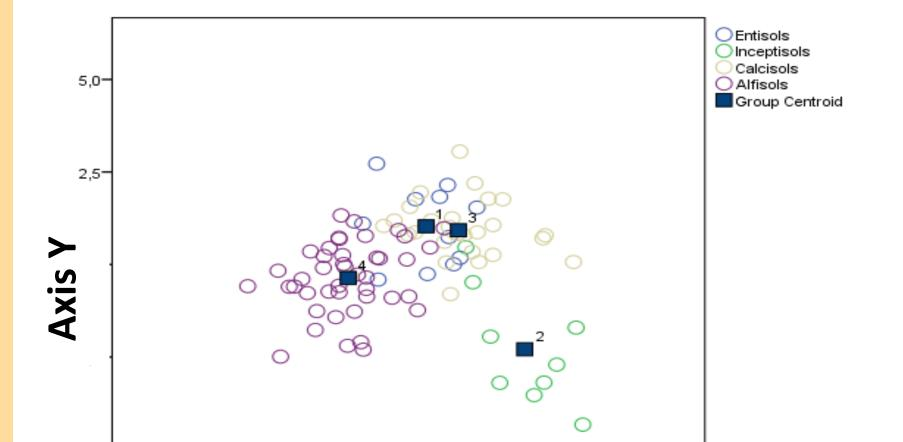


Fig 3. Maps of spatial distribution of pH (left) and CaCO₃ (right) in the P.D.O Valdepeñas

In the study of the major elements, Si and Ca are found in the highest average concentration (203.7 g/kg and 105.5 g/kg respectively). In the case of trace elements, the elements more abundant in average were Ba and Sr (361.8 mg/kg and 129.3 mg/kg respectively). Figures 4 and 5 shows the spatial distribution of these elements.



Regarding the statistical study, the result of principal component analysis allow us to establish four group to classify the studied soils (Entisols, Inceptisols, Calcisols and Alfisols). These groups have been used for the discriminant analysis, obtaining a 91% of correct grouping near the centroids. (Fig.6).

Bord

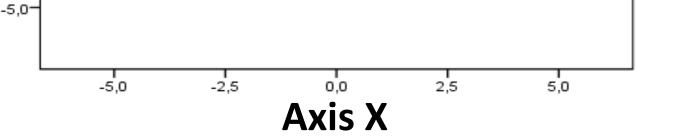


Fig 6. Grouping maps of the studied soils according to the established soil groups.



The physico-chemical properties and the contents of chemical elements allows classifying the soil of the studied area in 4 group according to the groups by Soil Taxonomy and FAO. This is the first step to make a soils map. Regarding the reported data it is possible to address the vineyard soils of the P.D.O. Valdepeñas that belong to four main order of soils.

ACKNOWLEDGMENTS

This study has been funded by P.D.O. Valdepeñas (UCTR180065)



TERCLIM I 2nd ClimWine Symposium I XIVth International Terroir Congress I 3-8 July 2022 I Bordeaux, France